H2020 review process – from 2014 exercise to 2019 State of Play

1st ENI SEIS II South Support Mechanism

Cécile Roddier-Quefelec, Project Coordinator – ENI SEIS II South Support Mechanism European neighbourhood policy activities


Regional Workshop on Indicators 17-18 May 2017, Copenhagen







H2020 review process - 2014



- Regional report published in May 2014
- Six country level assessments
- 6 key indicators
- Pilot review mechanism

 Set of agreed questions

 Output

 Activities Framing scientific/ policy questions

 Information development

 Assessment ready

 Making assessment

Reporting process (initial)



Horizon 2020 indicators (2014 reporting exercise)

IND 1 - Municipal waste generation (and composition)

IND 2 - Collected and treated municipal waste

IND 3 - Share of population with access to an improved sanitation system (total, urban, rural)

IND 4 - Volume of waste water collected, of which volume of waste water treated (and type of treatment)

IND 5 - Nutrient concentrations in transitional, coastal and marine waters

IND 6 - Release of toxic substances and nutrients from industrial sectors



H2020 review process – new context

- UfM Ministerial Declaration Athens 2014
 - Revised scope (pollution prevention, marine litter, hazardous waste)
 - 2015-2020 H2020 Programme of work
 - Evaluation of progress of the implementation of the UfM Ministerial declaration (2017)
- National Action Plan (NAP) update (2016), NAP implementation indicators
- Ecosystem approach IMAP common indicators (2016) assessing progress in achieving Good Environmental Status (GES), complementary to NAP/H2020 indicators as regard pollution reduction and preventions measures
- Sustainable Development Goals indicators
- Mediterranean Strategy on Sustainable Development (MSSD) indicators/dashboard
- Sustainable Consumption and Production (SCP) regional plan indicators
- Mediterranean Blue economy indicators



Implementation

H2020 Review and Monitoring Work programme 2015-2020

ENI SEIS II South Support Mechanism (WP1, 2, 4)

Ad-hoc working group on indicators

Consolidated team

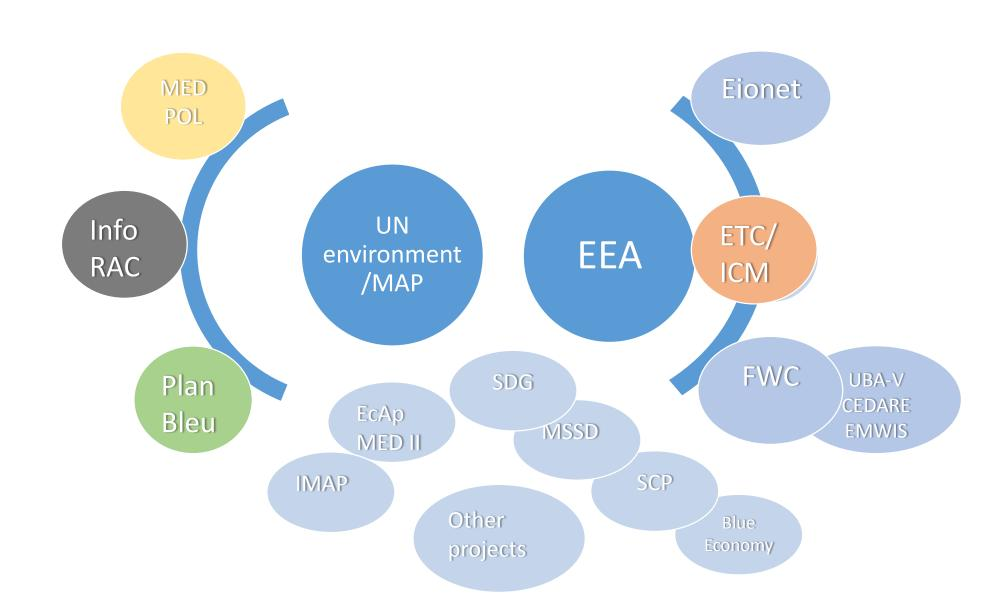
EEA/European Topic Center (ETC – Inland, coastal and marine waters) (Water, infrastructure, assessment)

UN environment MAP (Industrial emissions, PRTR, Waste, infrastructure)

Framework Contractor, EIONET (technical assistance, network)



Consolidated team and patnership



The project timeframe

H2020 Initiative for a cleaner Mediterranean

Athens Declaration (May 2014)

- H2020 programme of work 2015-2020
- H2020 Indicators and assessment

Quality Status Report IMAP InfoSystem

UNEP/MAP Barcelona
Convention

Ecosystem approach, SEIS principles

- NAP implementation
- IMAP set of common indicators
- MSSD

Indicator management, data service

2nd H2020 indicatorbased assessment

UNEP/MAP SOED

2020/2021 Next reporting cycle

2019

NATIONAL

REGIONAL

Inception phase

- Establishment of national work plans
- Governance structure/ NFPs

Anchoring the work in national setting

National Team (mandate, objectives)

2017

- National pilot/case
- National support
- Links to other initiatives
- H2020 Indicators
- Assessment framework

Results available

 Sharing of experiences among countries

2018

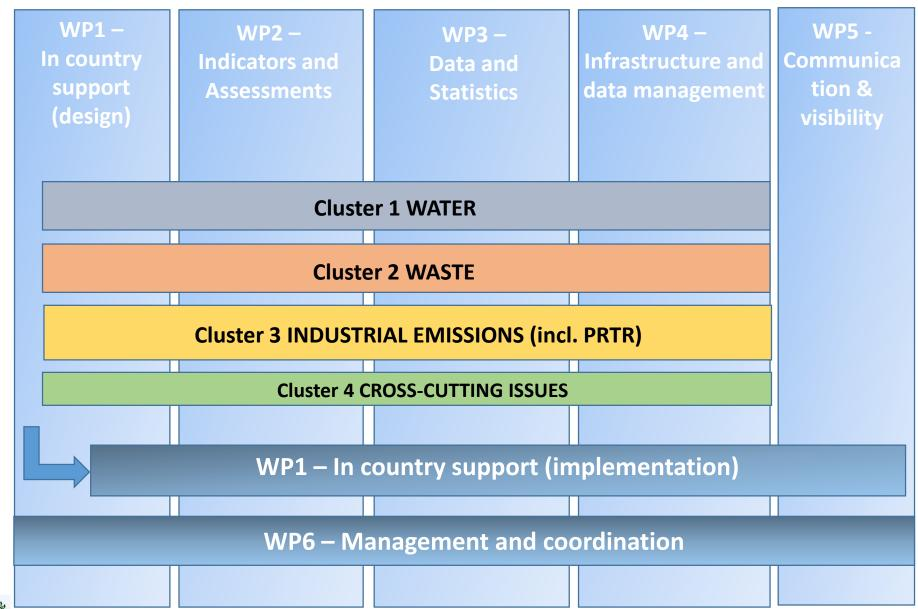
- National achievements in regional setting
- Data quality
- H2020 Country Profiles
- Endorsement of results

"Evidence-based policy making"

- Country-level assessments
- Contribution to the 2nd H2020 report
- Reporting/availability of indicators
- Policy briefs

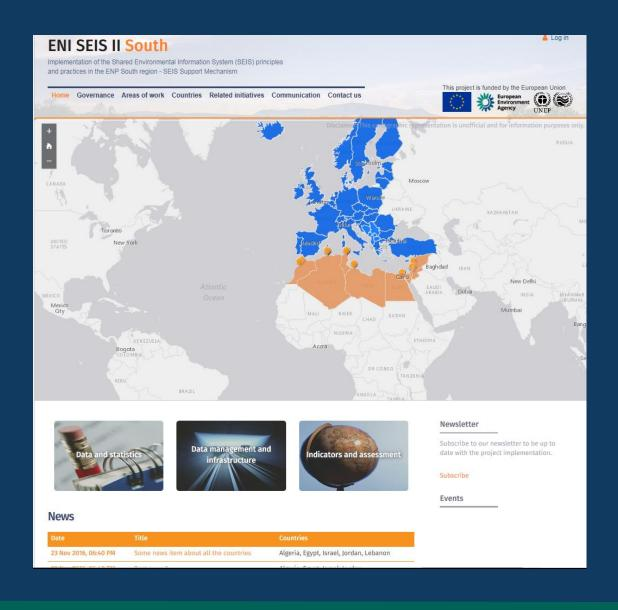
EU Euro-MED Global

Conceptual framework for the SEIS Support Mechanism - South









Thank you for your attention!

United Nations Environment Programme Coordinating Unit for the Mediterranean Action Plan

Vassileos Konstantinou 48 Athens 11635, Greece

www.unepmap.org

European Environment Agency (EEA)

Kongens Nytorv 6 1050 Copenhagen K, Denmark

E-mail: ENI-SEIS2@eea.europa.eu

<u> http://www.eea.europa.eu/</u>

http://eni-seis.eionet.europa.eu/south





