

REPUBLIC OF TURKEY MINISTRY OF ENVIRONMENT AND URBANIZATION

DATA INFRASTRUCTURE AND MONITORING ACTIVITIES IN TURKEY





Sevil ÖKSÜZ Expert VIENNA/ 06-07 November 2018

ENVIRONMENTAL REFERENCE LABORATORY





- Turkey's Environmental Data Assessment, Statistics and Exchange Capacities
- Environmental Indicators
- Integrated Marine Pollution Monitoring Programme
- Marine Monitoring Components, Assessment tools and indicators











Environmental Data Assessment, Statistics and Exchange Capacities

- Turkey is a party to all important international environmental conventions that provide regional and international cooperation, coordination and appropriate policy frameworks for handling environmental problems.
- Turkey has developed and implemented many strategy documents on various matters such as adaptation to climate change, reduction, conservation and sustainable use of biodiversity, erosion control and combating with desertification and afforestation. (EEA,SOER-2015, Chapter on Turkey)
- Regional Conventions on Black Sea and Mediterranean Sea protection are important political tools for Turkey attempts of protecting marine and coastal ecosystems.



Environmental Data Assessment, Statistics and Exchange Capacities


 «State of the Environment Report for Republic of Turkey» has prepared by Ministry of Environment and Urbanisation every four years with contributions of related institutions and organizations.


Report contains some environmental inventory, data and also some statistics about state of the air, climate change, water and wastewater management, waste, management of chemicals, nature conservation and biological diversity.



STATE OF THE ENVIRONMENT REPORT FOR REPUBLIC OF TURKEY








han the Project for Establishing Emergency Response Centers is completed, a system of emergency response to pollution marine environment by plat and other harmful substances will have been established for Turkey and possible environment

Before the Allohardy of Developed and Delevations are as used of page-balance of an assessment and energing on produce the the mean of Analogue and the second of the Lam is in a set of the angle frames are in the second of the product in the contrast, regional assessment the foreign and second on the second of the angle and angle the first contrast, regional assessment the foreign and second of the angle and second of the energy of the second of the energy of the second of the energy of the second of the energy of the second of

The Community of Statistics of Comparison Statistics Comparison in the an provide Respiration Research temperatures and the Statistical Research and the Statistical Research and the Statistical Research and Resear


Also, suborally and internationally ecognized trainings and drifts are organized in costal facilities that own an approved plan, in this way, the national capacity for being prepared for polyclon of manne environment by oil and other harmful substances has improved.







Yearly Prepared Environmental Indicators...

- Ministry of Environment and Urbanization—has been prepared of the «Environmental Indicators» booklet every year since 2006;
- The main purpose of the «Environmental Indicators» is to represent the relationship between the environment and the sectors and to monitor the activities that have environmental impacts in a sequence and to monitor the results of the implemented environmental policies and strategies. It also aims to assist in determining plans, programmes and policies, preparing legislations and providing information.







Environmental Indicators

 Booklets have been developed and become more detailed since the very first booklet

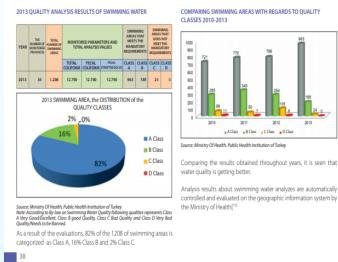
T.C.

BAKANLIĞI

CEVRE VE SEHIRCILIK

- "Environmental Indicators 2006" consisting of 11 headings with 24-indicators was published
- Currently is prepared to 15 headings and 69 indicators
- Environmental Indicators Booklets are published on the Ministry's web site and open to public both Turkish and English.

5- WATER- WASTEWATER



	Çevresel Etki Değerlendirmesi, İzin ve Denetim Genel Müdürlüği
ED Kararları 🗆	Çevresel Göstergeler Kitapçığı
rojelerin ÇED Haftalık Toplantı Listesi	- Çevresel Göstergeler, çevremizin içinde bulunduğu karmaşık durumu tüm paydaşların anlayabileceği en basit ve sade haliyle anlatan önemli bir araçtır.
eterlik Belgesi Tebliği Kapsamında eterlik Belgesine Sahip Kurum-Kurulus	Çevresel göstergelerin önemli bir işlevi, çevre problemleriyle farklı detaylarda ilgilenen toplumun, çeşitli kesimleri arasında ortak bir dil oluşturmasıdır. Dünyanın gek çok ülkesinde çevresel göstergeler: karar verme süreçlerinde, çevresel konularda kamu bilincinin arttırılmasında ve çevre politikalarının sonuçlarının ülenmesinde fikir oluşturmayak aktıs ağılamaktadır.
	Ülkemizde de çevresel göstergeler kitapçığı Bakanlığımız koordinasyonunda ve dığer ilgili kamu kurum ve kuruluşların katkılarıyla her yıl yeni cevresel konular da ilave edilerek hazırlanmakta yararlanıcıların bilgisine sunulmaktadır.
Duyurular/Talimatlar	2006 yılından beri hazırlanan çevresel göstergeler kitapçıkları öncelikli çevre sorunları konularında rehberlik etmiş, karar alıcıların,
ED Uygulamaları 🛛	araştırmacıların, istatistik verilerini kullanıcıların ve tüm çevreyle ilgili paydaşların çevrenin gidişatı hakkında fikir edinmesine ışık tutması hedeflenmiştir.
	Çevresel göstergelere veri ve değerlendirmeleri yıllara göre içeren kitapçık her yıl Türkçe ve İngilizce olarak hazırlanmaktadır.
emel Çevresel Etkiler Kitapçıkları ve ektörel Kılavuzlar	"Çevresel Göstergeler" hakkında daha detaylı bilgiye <u>http://cevreselgostergeler.csb.gov.tr/</u> adresinden ulaşabilirsiniz.
018 Yılı Birim Fiyat Listesi	CO TORNEYAT



Environmental Data Assessment, Statistics and Exchange Capacities

- Turkish Statistical Institute (TUIK): to compile, evaluate, analyze and publish national statistics in the fields of different areas also environmental data.
- As an example; drinking water networks and water treatment plants, municipal wastewater statistics, municipal waste statistics has been published since 1995.
- Variable selection of statistical data in the web site of institute and data can export TUİK's web site as html, cvs, excel, xml and pdf formats.





INTEGRATED MARINE POLLUTION MONITORING PROGRAMME-TURKEY

Since the beginning of the 2000s; National Marine Pollution Monitoring Programme (Ministry of Environment and Urbanization funded) aims to;

- provide information for marine and coastal water management strategies
- evaluate the pressures and effects stemming from human activities,
- identificate national marine monitoring system and coastal management policies and strategies and the setting up of the impacts of the measures taken,
- provide regional and international reporting obligations



INTEGRATED MARINE POLLUTION MONITORING PROGRAMME - TURKEY

- Ongoing monitoring activities ;
- Black Sea; Mediterrenian Sea, Marmara Sea are involved. Totally 353 stations are monitored. Programme is based on Regional Conventions (BSIMAP, IMAP), EU Directives (WFD, MFSD), National Legislation
- Chemical, ecological and hydromorphological assessments are carried out acc. to designated marine assessment units and water bodies
- Monitoring results have evaluate within pressure and impact analyzes and data have been reported to MEDPOL, EEA, Black Sea Commission, <u>TURKSTAT</u> and related public institutions
- QA/QC assurance obtained by certified reference material and intercalibration tests.

INTEGRATED MARINE POLLUTION MONITORING ÇEVRE VE ŞEHİRCİLİK PROGRAMME – TURKEY

Marine Assesment Units of Turkey-in line MSFD

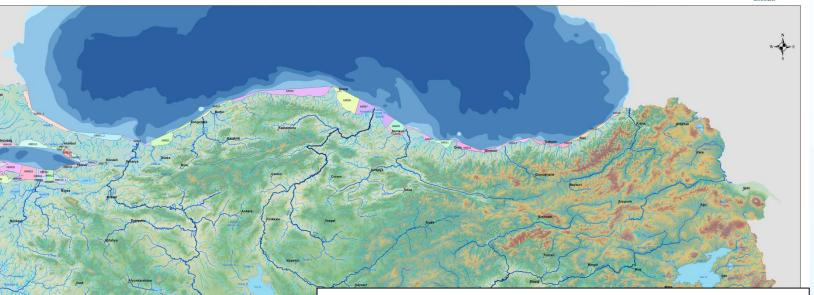
T.C.

MAM

BAKANLIĞİ

Denizlerde Bütünleşik Kirlilik İzleme Projesi (Çevre ve Şehircilik Bakanlığı, ÇED, İzin ve Denetim Genel Müdürlüğü, 2017)





Kıyı suları: Türkiye kıyılarının en dış uç noktalarından çizilen düz esas hattan itibaren deniz tarafına doğru 1 deniz mili (1852 m) mesafeye uzanan suları ve bunların deniz tabanı ve altı

Coastal waters: Toward the sea side essentially straight line drawn from the outer extremes of the coast of Turkey 1 nautical mile (1852 m) distant waters and their marine basins and submarines



MONITORING COMPONENTS

According to descriptors of MSFD and GES

- **Descriptor 1**. Bidodiversity (Alien species together) Plankton, Macro Flora, Macrozoobenthos and fish
- Descriptor 3. Commercial seafood
- **Descriptor 4:** Food network
- Descriptor 5: Euthrophication
- Descriptor6: Sea Basin Integrity
- **Descriptor 7:** Hydrographic Features
- **Descriptor 8&9:** Pollutants

Sediment and biota pollution monitoring , Radioactivity

Descriptor 10: Marine litters

Microplastics, Sea bottom macro marine litter, Digested litter

Offshore Monitoring

Advanced Monitoring Activities:

Real Time Monitoring Satellite Views Coastal Ecosystem and Landscape Monitoring of Microbial Pollutants

 our marine monitoring system contains indicators mostly can be linked H2020 Indicators 5.1

(5.1 Nutrient concentrations in transitional, coastal and marine waters)



ASSESSMENT TOOLS AND INDICATORS

 Developed according to Regional Conventions (IMAP and BSIMAP), WFD, MFSD, National Legislation, EU Directives, and « National Standardization of Marine Monitoring Project» (2015-2016) Marine Monitoring Guidelines Covers

Indicators:

-Concentration of Nutrient Components Concentration of Chlorophyl-a **Evaluation Tools:** -Oxygen level- deep Oxygen level -National Regulations, -Phytoplankton species irruption, biomass, species, variety -WFD- 5th Class: Ecological quality indexes (F, D, d, J', H') (OOAO)-Irruption of toxic groups - Chemical Quality Claasification -Selective Phytoplankton groups irruption(diatom/flagellate) - Trend Analyze -Zooplankton species irruption, biomass, species, variety - Sediment ERL, ERM, ZF indexes -Biota Turkish Food Codex, WHO, -Macroalg species irruption 2013/39/EU Annex-I, EC/1881/2006 -Selective Macroalg groups irruption((R/C) -TRIX, BEAST -Ecological evaluation index (EEI) -Nutrients proportion -Macrozoobentos species irruption, biomass, species, variety - Pressure and Impact index: LUSI/LUSIVal -AMBI-M-AMBI, BENTIX, MEDOCC, TUBI (2015) indeksleri, MA-LUSI indeksi -Fish species irruption, biomass, species, variety, -Pollution Concentrations (sediment ve biota) -Microplastics amount classification (marine water, sediment) -Marine Litters

THANK YOU.....

Contact Us:

Environmental Reference Laboratory Haymana Yolu 5. Km Gölbaşı/Ankara/TURKEY

Tel: +90 312 498 21 50

laboratuvar@csb.gov.tr

Photo: James Watt