Tbilisi | Wednesday 14 November 2018 | Maia Javakhishvili, NFP

SESSION 2

National impacts and deliverables of the ENI SEIS II East project







0. National Commitments on SEIS

Association Agreement

- DIRECTIVE 2003/4/EC on public access to environmental information
- setting up of practical arrangements under which environmental information is made available to the public and the applicable exceptions;
- ensuring that public authorities make environmental information available to the public;
- establishment of procedures to review of decisions not to supply environmental information or to supply only partial information;
- establishment of a system for disseminating environmental information to the public.

Association Agenda

 Enhance environmental governance by ensuring public access to environmental information and public participation in decision-making, by involving all interested stakeholders, as well as by improving environmental information sharing in line with the principles of the Shared Environmental Information System (SEIS)

Conventions

 Convention on Access to Information, Public Participation in Decision-making and Access to Justice in Environmental Matters (Aarhus Convention)

European Environment Agenc



1. Progress towards the expected results - Infrastructure (1/4)

Environmental Information and Knowledge Management System



proces

UNCCD UNFCCC UNCBD

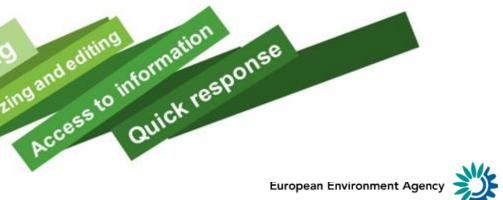
Visualizing Nodeling Forecasting

nalyzing and editin

- provides opportunity to public to have easy access to various environmental information
- ensures exchange of environmental information between stakeholders
- facilitates implementation of international obligations
- improves efficiency of environmental decision-making and policy-making

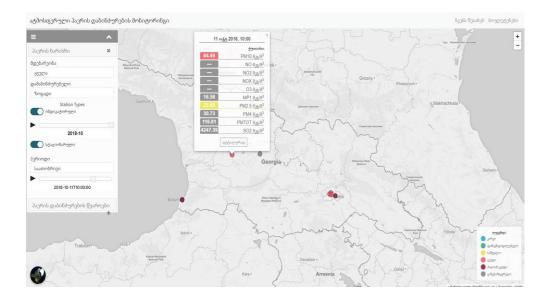


eims.eiec.gov.ge



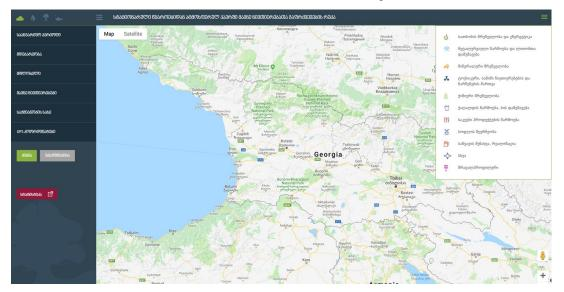
1. Progress towards the expected results - Infrastructure (2/4)

Ambient Air Quality Portal





Information on Emission from Stationary Sources in Interactive E-Map

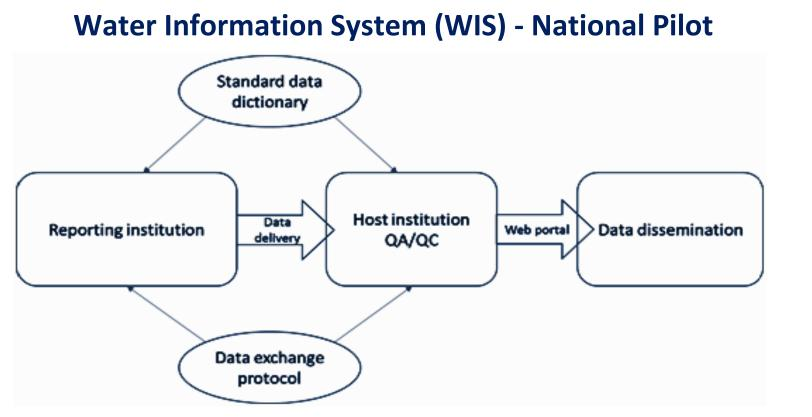


http://map.emoe.gov.ge/





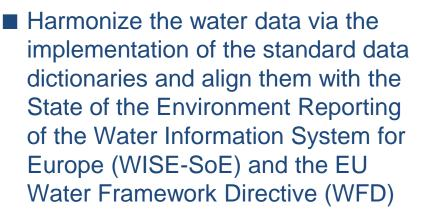
1. Progress towards the expected results - Infrastructure (3/4)



Simplified model of water information system

<u>Risk</u>

Low level of integration of WIS elements



- Develop a national portal for the water data and information by replicating the concept of the Water Information System for Europe (WISE)
- Publish the indicators and underlying data on the national portal of water information system





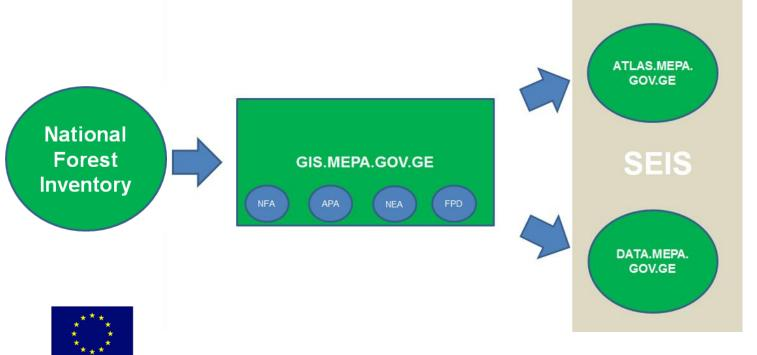
1. Progress towards the expected results - Infrastructure (4/4)

Web-based Forest and Land-use Information and Decision Support (FLUIDS) System

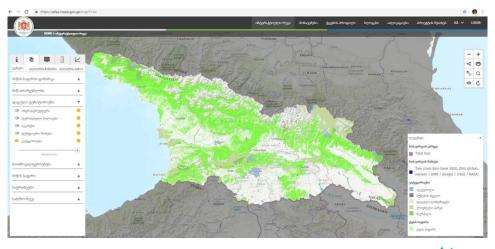
- Data management tool
- Store, organize and integrate large amounts of forest and land-use related data from multiple sources
- Ability to perform required analysis





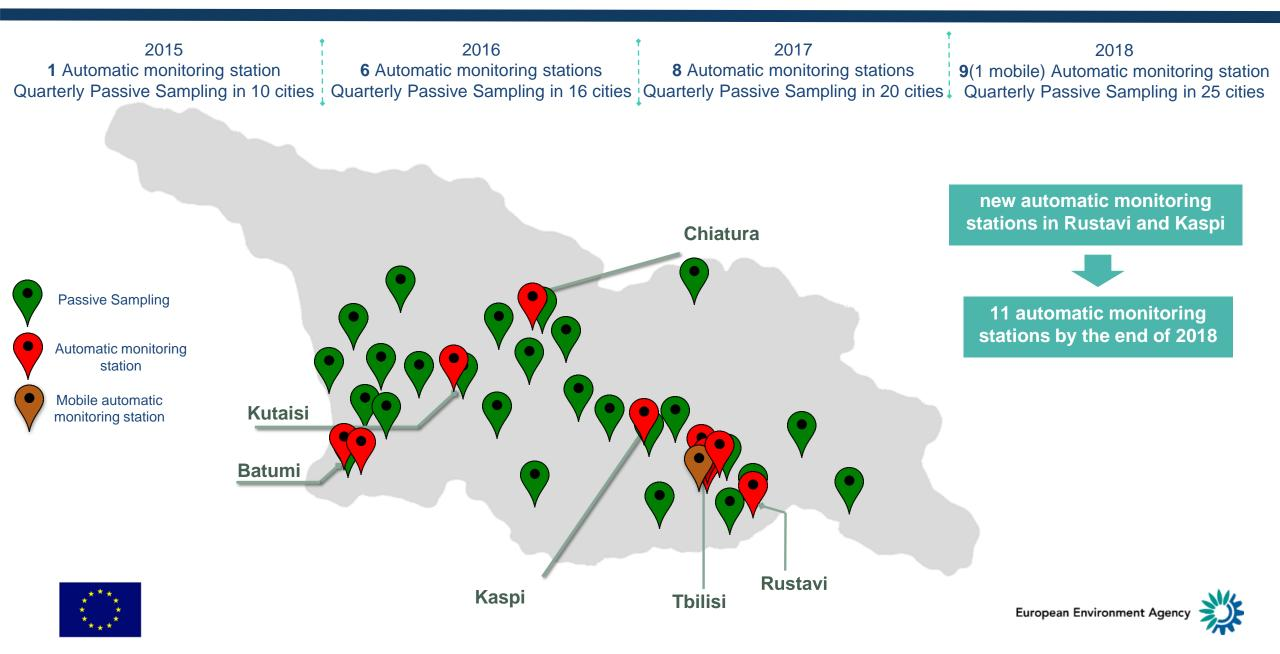


https://atlas.mepa.gov.ge

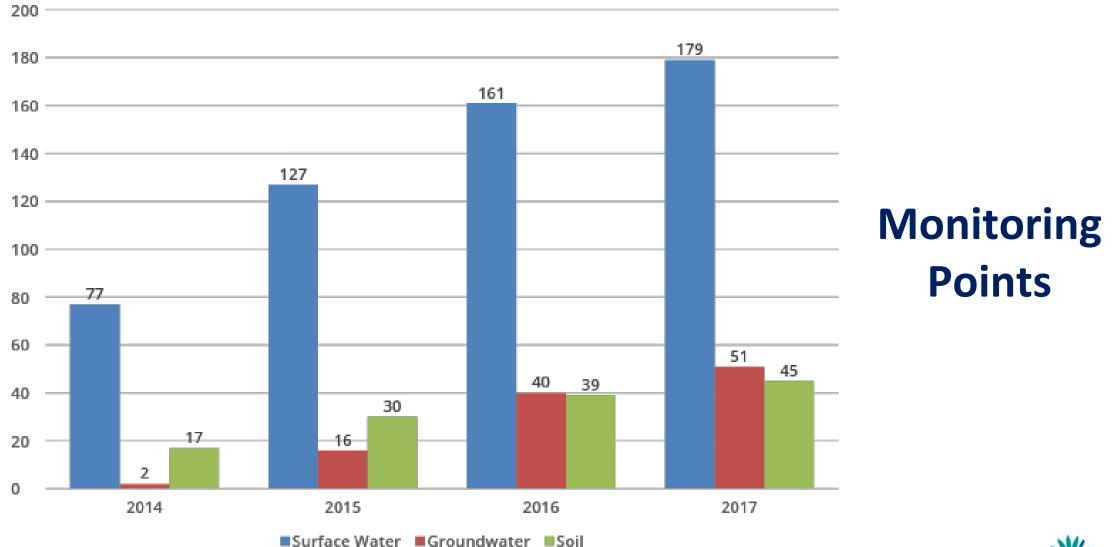


European Environment Agency

1. Progress towards the expected results - Content (1/2)



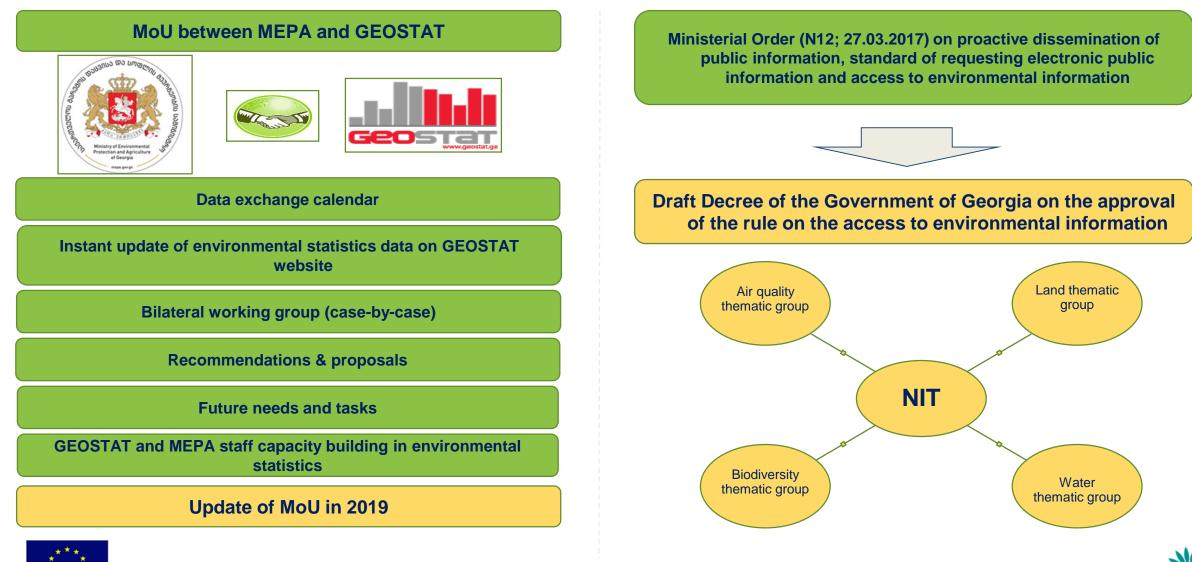
1. Progress towards the expected results - Content (2/2)







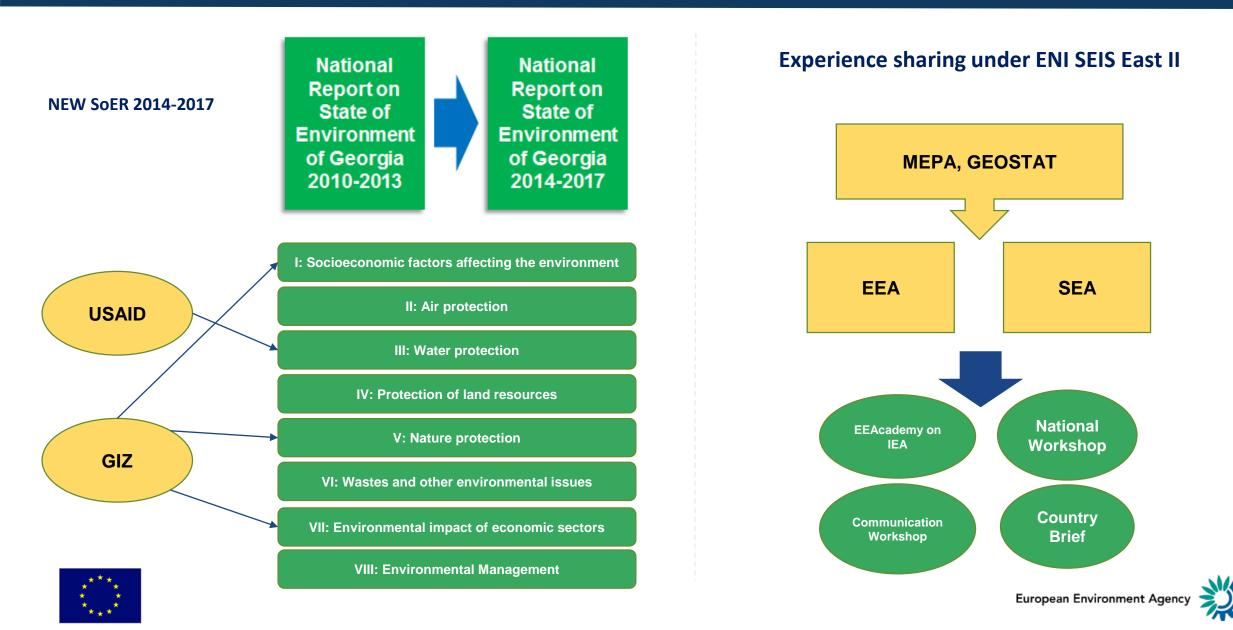
1. Progress towards the expected results - Coordination (1/1)



European Environment Agence



2. SEIS to support a regular assessment process (1/3)



2. SEIS to support a regular assessment process (2/3)

Water Quantity Indicators

C1: Renewable freshwater resources

- C2: Freshwater abstraction
- C3: Total water use
- C4: Household water use per capita

C5: Water supply industry and population connected to water supply industry

Water Quality Indicators

C10: BOD and concentration of ammonium in rivers C11: Nutrients in freshwater

Biodiversity Indicator

D1: Protected Areas





2. SEIS to support a regular assessment process (3/3)

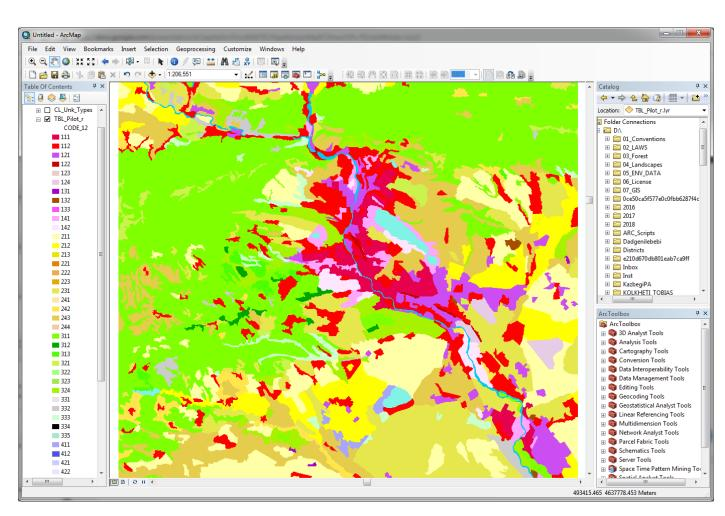
Land Component

CORINE Land Cover

Pilot Project Tbilisi Urban Area and Surroundings 50kmx50km

Main achivements:

- Methodologies are harmonised in line with EU/EEA - CORINE Land Cover;
- Inter-institutional working group established at national level;
- Pilot Project implemented.



Tbilisi Capital Urban Area - CLC Status Layer 2018





3. Sustainability and connectivity (1/2)

Synergies between the ENI-SEIS network and other regional initiatives and projects







New Project funded by the EU: EU4Environment





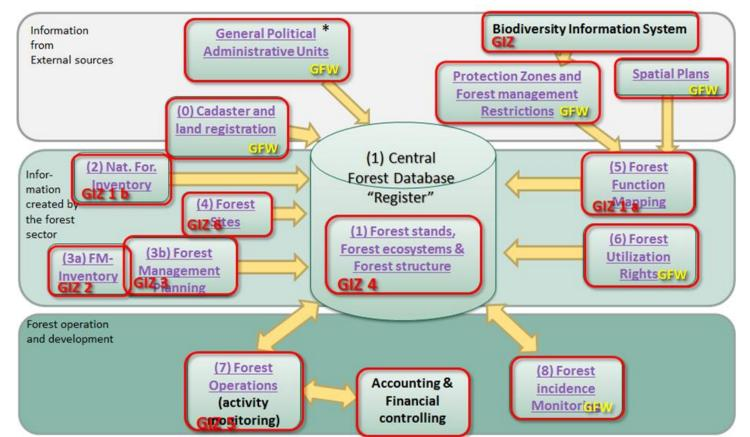
3. Sustainability and connectivity (2/2)

Further Development of Environmental Information and Knowledge Management System

Develop and integrate additional thematic modules in the system for dissemination of environmental information in the country

Development of Forest Information and Monitoring System (FIMS)

- Pool and systematize all forest related information
- Provide access to other relevant databases of the country
- Ensure public access to forest related information
- Support decision makers from various forest authorities



Development of Forest Information and Monitoring System (FIMS)







Thank you for your attention!

Maia Javakhishvili

Deputy Head Department of Environment and Climate Change Email: Maia.Javakhishvili@mepa.gov.ge

Tbilisi, Georgia 14 November 2018

